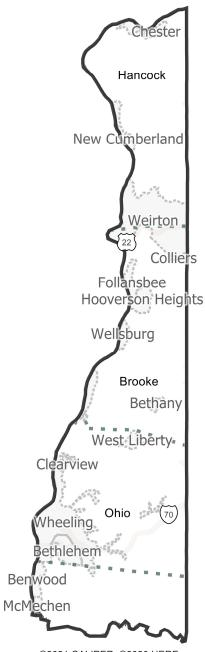


©2021 CALIPER



©2021 CALIPER; ©2020 HERE

8

Field	Value
District	1
Population	102861
Deviation	-2,652
% Deviation	-2.51%

Field	Value
District	2
Population	109870
Deviation	4,357
% Deviation	4.13%

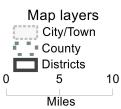


©2021 CALIPER

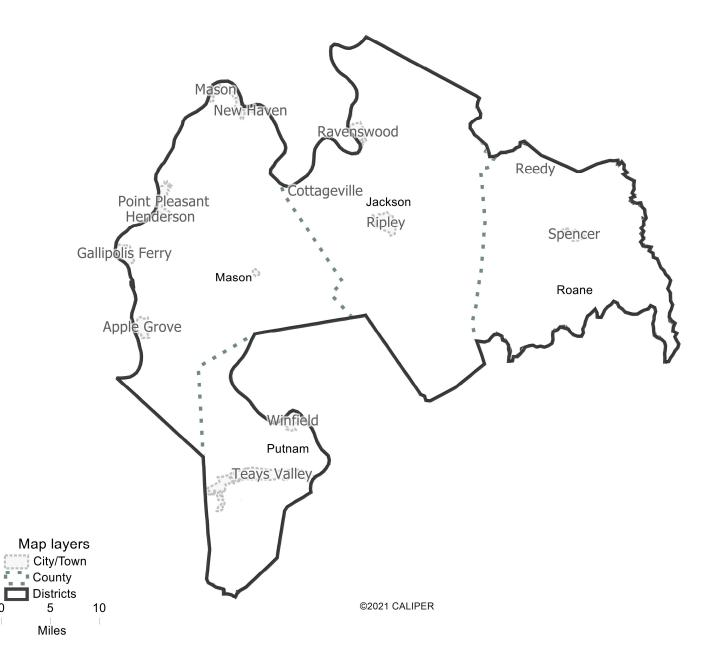
Map layers City/Town County Districts 0 7.5 15 Miles



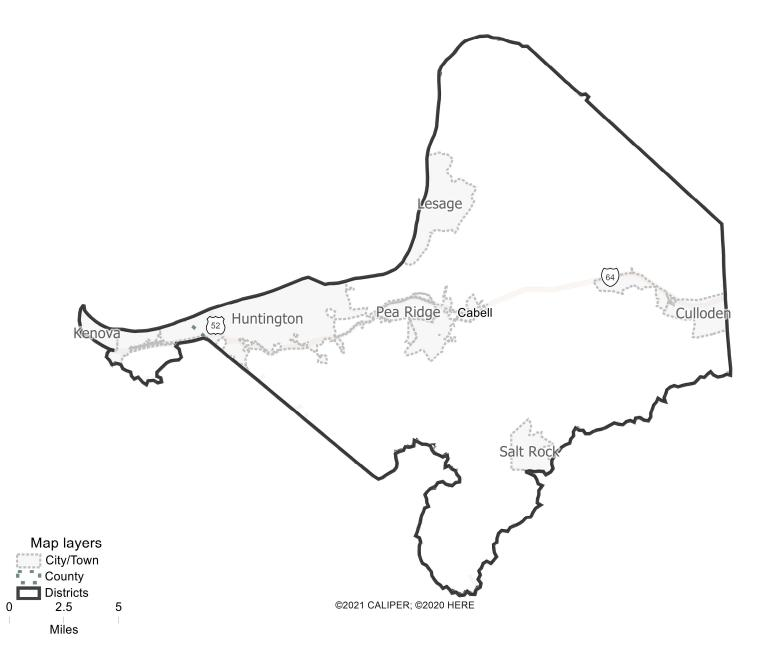
Value
3
103372
-2,141
-2.03%







Field Va	lue
District	4
Population 1041	173
Deviation -1,3	340
Deviation -1.27	7%

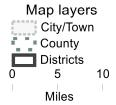


Field	Value
District	5
Population	104177
Deviation	-1,336
% Deviation	-1.27%

Field

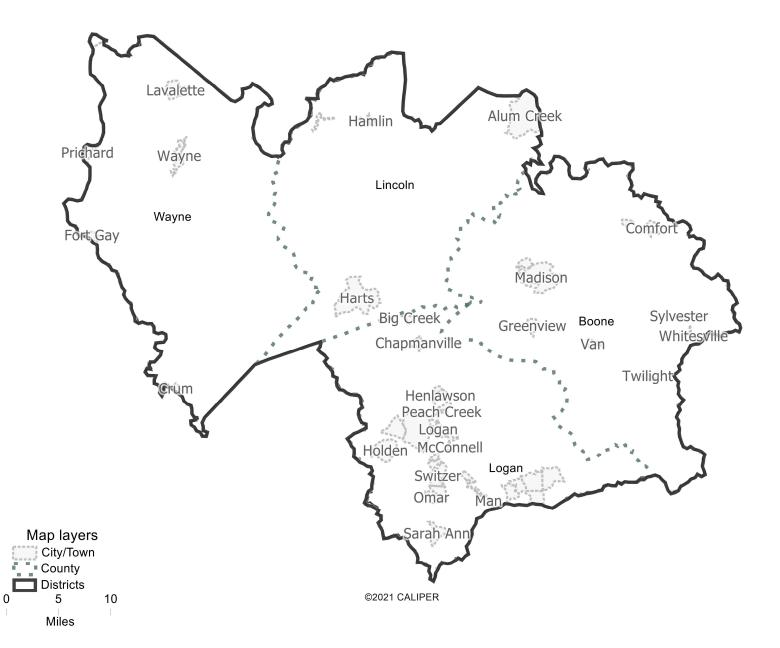
Value 6 100918 -4,595 -4.35%

	District	
	Population	
	Deviation	
	% Deviation	
Chattaroy Williamson Red Jacket Matewan Gilbert Creek Gilbert Creek Gilbert Creek Matewan Gilbert Creek Matewan Gilbert Creek Matewan Gilbert Creek Montcalm Raysal Bud Northfork Lashineet McDowell Gary Mullens Bud Northfork Bud Davy Welch Northfork Bud Buewell Buewell Buewell		



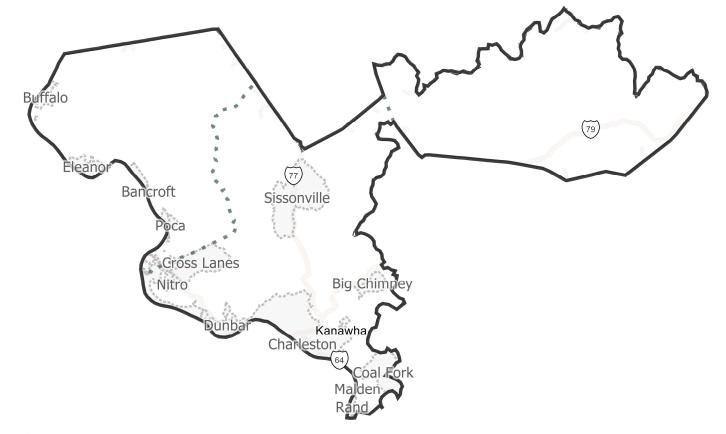
Kennit

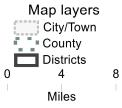
©2021 CALIPER



Field	Value
District	7
Population	100393
Deviation	-5,120
% Deviation	-4.85%

Field	Value
District	8
Population	101031
Deviation	-4,482
% Deviation	-4.25%



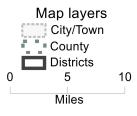


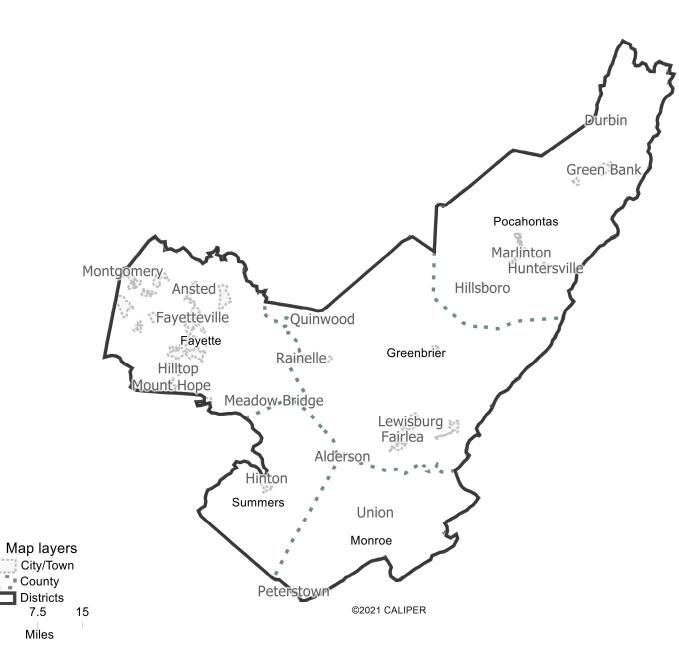
©2021 CALIPER; ©2020 HERE



Value	Field
9	District
100999	Population
-4,514	Deviation
-4.28%	% Deviation

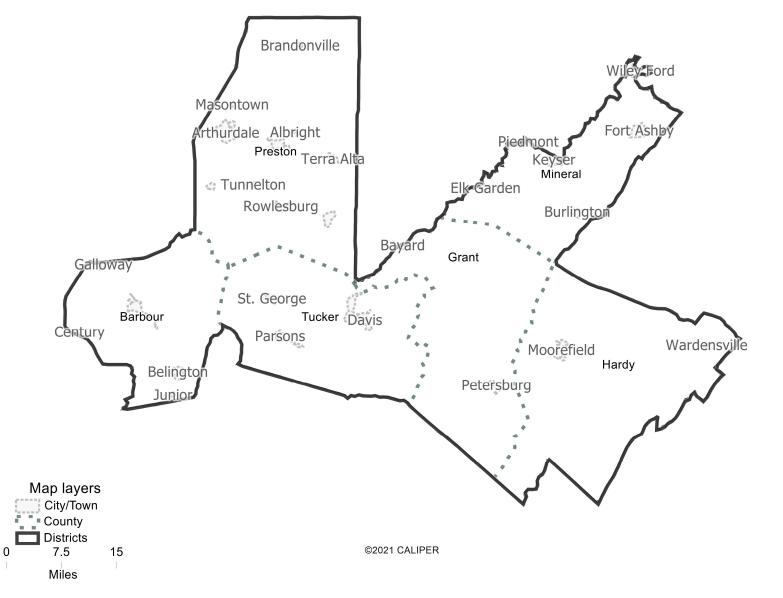
©2021 CALIPER; ©2020 HERE



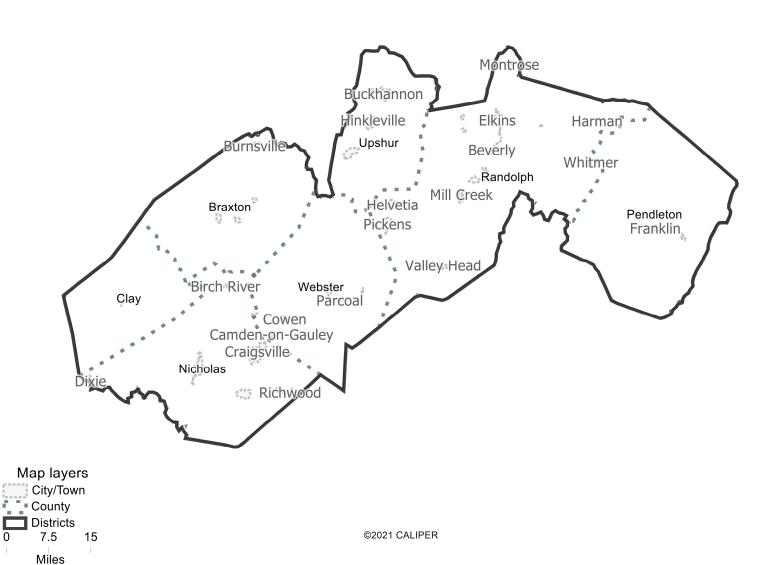


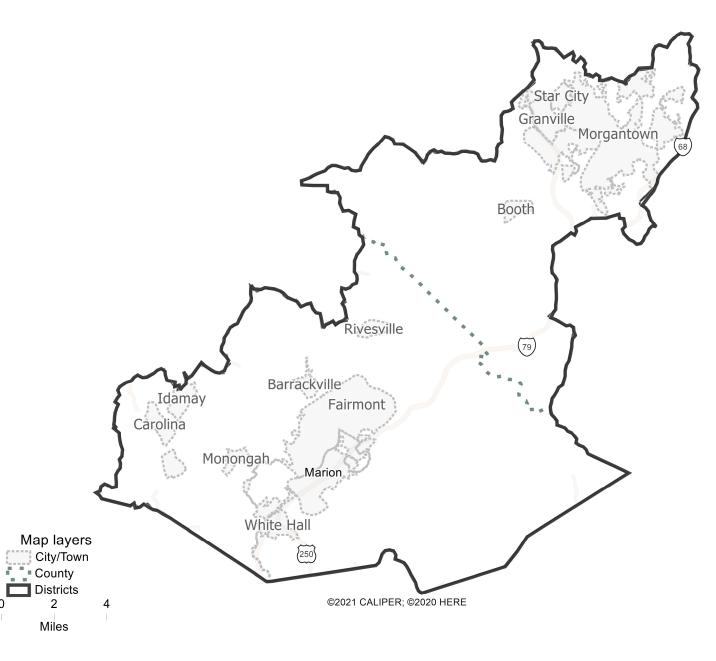
Value	Field
10	District
105669	Population
156	Deviation
0.15%	% Deviation

Field	Value
District	11
Population	108656
Deviation	3,143
% Deviation	2.98%



Field	Value
District	12
Population	111371
Deviation	5,858
% Deviation	5.55%

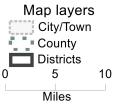




Value	Field
13	District
109940	Population
4,427	Deviation
4.2%	% Deviation



Field	Value
District	14
Population	110100
Deviation	4,587
% Deviation	4.35%

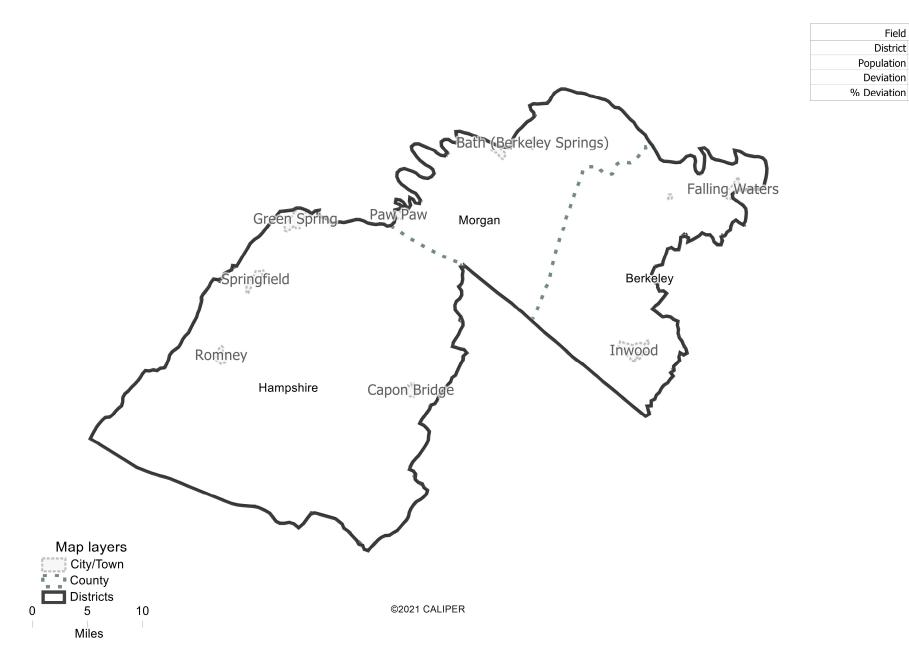


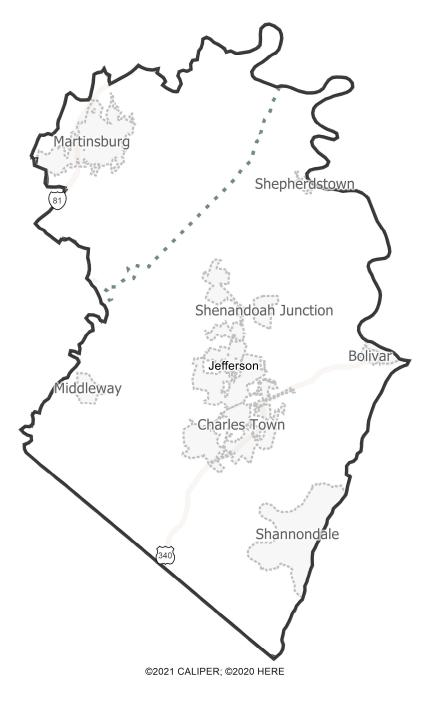
Value

3,745 3.55%

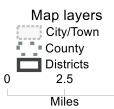
15 109258

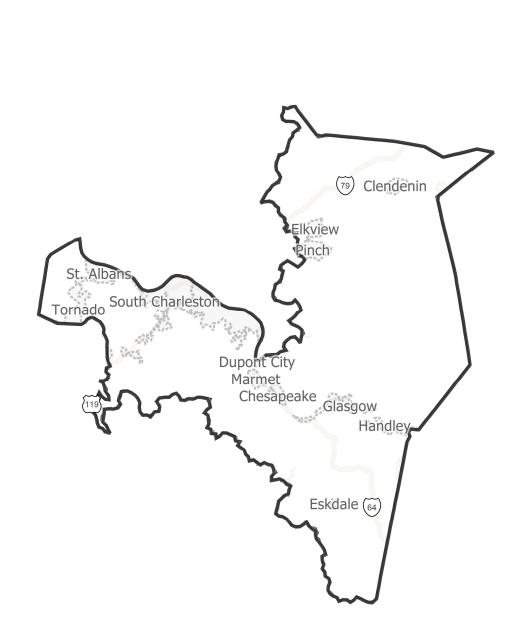
Field District





Field	Value
District	16
	10
Population	110675
Deviation	5,162
% Deviation	4.89%





FieldValueDistrict17Population100253Deviation-5,260% Deviation-4.99%

©2021 CALIPER; ©2020 HERE

Map layers City/Town County Districts 0 4 8 Miles